City of Barre, Vermont

November 10, 2022 at 5:30 pm



Regular Meeting of the **Planning Commission** 

Venue Options:

Council Chambers, City Hall Zoom <u>https://us06web.zoom.us/j/83604836326?pwd=SVR0TjNySy9hRE5pY2duUFZ6bE95dz09</u> Meeting ID: 836 0483 6326 Passcode: 381819 Phone: 1 (929) 205-6099 US (New York – Long distance rates will apply)

## Agenda

- 1. Call to order 5:30 PM
- 2. Adjustments to the agenda
- 3. Approval of Minutes
  - 1. October 27, 2022 view draft minutes
- 4. Public Comment (for something not on the agenda)
- 5. New Business
  - 1. Presentation from I Love Cows Solar LLC at 0 Allen Street regarding their application for a certificate of Public Good
  - 2. Approval of council's Municipal Planning Grant Resolution for application.
  - 3. Review of draft Municipal Planning Grant application.
- 6. Confirm date of next meeting
  - 1. December 8, 2022
- 7. Staff updates
- 8. Roundtable
- 9. Adjourn

# **Barre City Planning Commission**

### October 27, 2022 Meeting Minutes

Present: Michael Hellein (Chair), Amanda Gustin (Vice Chair), Joe Reil (Secretary), Rosemary Averill, David Sichel, Becky Wigg

Absent: Raylene Meunier

Staff: Janet Shatney (Director of Planning, Permitting & Assessing)

Visitors: None

1. Call to Order.

5:30pm.

2. Adjustments to the Agenda.

None.

- 3. Approval of Minutes.
  - i. September 22, 2022 view draft minutes

#### Gustin moves to approve, Reil seconds, unanimous in favor.

4. Public comment (for something not on the agenda)

None.

- 5. Old Business
  - i. Approval of council's Bylaw Modernization Grant Resolution for application.

#### Gustin moves to approve, Sichel seconds, unanimous in favor.

ii. Review of final draft of Bylaw Modernization Grant application.

Gustin asks if the amount of space in the boxes on the form are limited, Shatney confirms that they are.

Sichel has several suggestions, in different sections.

Project Description & Summary Overview section:

Add "Zoning" to first sentence, to read: ...Development Ordinance and Official *Zoning* Map...

Modify next sentence: ...examination of our community's preferences and needs <u>and will identify ways to</u> reduce barriers...

Community Need section:

Sentence beginning "Being able to expand housing": ...such as co-housing or <u>and</u> new development...

Sentence beginning "The consultant could assist": ...propose changes <u>to</u> <u>zoning ordinance provisions</u> that may hinder...

Later in the same sentence: "...updating our zoning <u>in ways</u> that could continue..." and removing the comma after Municipal Plan" later in that sentence.

Second to last sentence, fixed minor typo, Assessmenet:...called the "Housing Needs <u>Assessment</u>"

Last sentence: ... so that housing continues to sell *and rent* in the city...

Public Outreach section:

First sentence: "...outcomes from our Vermont Council on Rural Development <u>All In For Barre</u> process...

For the Public Outreach section Gustin suggests to add a sentence talking about some of the specifics for Barre City's needs, regarding how the Barre City Population is particularly vulnerable to housing challenges and include current relevant statistics, such as poverty rate, cost burden of housing, turnover of housing, etc. Sichel notes that the Whitepaper that the Housing Task Force recently issued includes some relevant information.

Gustin suggests writing a sentence adding the relevant information to submit to Shatney for inclusion. Further suggestions to include that Whitepaper, as well as a recent BADC letter of support for the grant, as attachments to the application, Shatney agrees.

Gustin's suggested text to add to application (modified by suggestions from the Commission):

"Barre City's population is especially vulnerable to the statewide housing crisis. 23% of the population of Barre City lives at or below the poverty level and 43% are cost-burdened in their current housing situation (spending 30 percent or more monthly on their housing; in fact 20% spend more than 50% of their monthly incoming on housing), in addition Barre City has a high percentage of renters meaning many residents are especially in need of quality affordable rental housing, something especially scarce in the current crisis. Though Barre City's average rental unit rate is lower than County and State average our high rate of poverty means that more of our citizens are still cost burdened by their housing."

In the Project Location setting Hellein suggests removing "easily", changing sentence to ...any section of the city is walkable or bikable.

Hellein has a suggested addition for the same section (modified by suggestions from the Commission):

An example of a potential area of focus would be unlocking infilled residential development within Barre City's existing street network by scaling density to reflect existing patterns of development in city neighborhoods and nearby development in adjacent municipalities.

Wigg asks question regarding the budget, noting a discrepancy in the total amounts listed on the two tables on Page 2. Some discussion around this and there is some confusion about the instructions for the form regarding the amount requested and the State of Vermont match. Shatney will call to confirm prior to submitting.

#### 6. New Business

i. Consider options for Municipal Planning Grant application, providing guidance for initial draft.

This grant would provide money for a specific (not too large) Planning activity. Hellein suggests that the 2012 Summer Street Plan may be a good option.

Sichel brings up a concern that there may not be time or staff resources to prepare another application. Shatney is willing to put in the work if we can identify a project.

Discussion around Summer Street Plan and suggestion that part of the grant request could be resources to bring it up to date, as well as discussion around the timing in order to get this to Council in time and to get the application ready in time.

Consensus to try moving this forward to discuss further in the next Planning Commission Meeting no November 10.

#### 7. Confirm Date of Next Meeting.

- i. November 10, 2020
- 8. Staff Updates.
  - i. Have received the Allen Street 45-day notice for a solar community out on Allen Street (details included in Agenda posted on the City Website).

Shatney suggests inviting them to a future Planning Commission Meeting.

Wigg asks what the Planning Commission's role is, Shatney responds that we are a required part of this process, though we don't have much power. Consensus is to have them on a future agenda.

- ii. Gustin asks about proposed demolition of Italian Baptist Church Property, as it is a National Historic Landmark. Shatney indicates the owner would likely not be able to proceed with the demolition. Discussion around making demolition conditional city-wide and how that would impact these requests and actions and possibly adding to our list of short-term changes.
- 9. Round Table.

None.

10. Adjourn

Gustin moves to adjourn, Averill seconds, unanimous in favor.



October 13, 2022

City of Barre City of Barre Planning Commission Central Vermont Regional Planning Commission

#### Re: <u>I Love Cows Solar, LLC's 45-Day Notice to Persons and Entities Entitled to</u> <u>Notice Pursuant to Public Utility Commission Rule 5.402(A), for a Proposed 2.5</u> <u>MW Solar Array to be located off Allen Street in the City of Barre, VT.</u>

Dear Sir or Madam:

I Love Cows Solar, LLC (the "Applicant"), is pleased to provide you with this 45-Day notice in advance of filing a petition for a Certificate of Public Good with the Vermont Public Utility Commission ("Commission" or "PUC"), for a 2.5 MW solar electric generation facility to be known as the "I Love Cows Solar Project" (the "Project"). The Applicant proposes to construct the Project on property located off of Allen Street in the City of Barre, Vermont (the "Site"). This notice is provided in accordance with 30 VSA § 248, Vermont Statutes Annotated ("Section 248"), and Public Utility Commission Rule 5.402.

Pursuant to Commission Rule 5.402, the following letter includes information sufficient to understand the overall Project including the location of the facility, a description of the proposed Project, construction plans and equipment to be used. This letter also describes the rights of the noticed parties to comment on the Project plans and participate in the Section 248 review process.

This letter contains descriptions of the following:

- I. 30 V.S.A. § 248 Process Information;
- II. Project Description;
- III. Site Selection and Consideration of Alternatives
- IV. Construction and Transportation
- V. Preliminary Assessment of Environmental and Aesthetic Impacts;
- VI. Project Benefits;
- VII. Expected Filing Date.

Included as attachments to this letter are:

I. Location Map / Preliminary Site Plan



- II. Preliminary Natural Resources Map
- II. Representative Equipment Specifications

#### I. 30 V.S.A. Section 248 Petition and Notice

The state permitting process for electric generation facilities requires the Applicant to provide notice to certain entities and persons 45-days prior to a formal filing with the PUC. These include:

- The affected municipal legislative bodies;
- The affected municipal and regional planning commissions; and
- The Public Utility Commission.

The Applicant has also provided this 45-day notice to:

- The Department of Public Service
- The Agency of Natural Resources

Per Commission Rule 5.402(A), the municipal and regional planning commissions shall make recommendations, if any, at least seven (7) days prior to the intended filing date, which filing date is expected to be 45 days from the date of this notice.

Affected municipal and regional planning commissions may also provide revised recommendations within 45 days of the date on which the Applicant files its petition with the Commission, if the petition contains new or more detailed information that was not previously included in the original filing with the municipal and regional planning commissions pursuant to Section 248(f).

Recommendations made to the Commission pursuant to Section 248(f), or the lack of such recommendations, shall not preclude municipal or regional planning commissions from presenting evidence during technical hearings if granted party status.

#### Please send all recommendations during this 45-Day notice period to:

Vermont Public Utility Commission c/o Clerk of the Commission 112 State Street Montpelier, VT 05620-2701

AND

Encore Renewable Energy Attn: Phillip D. Foy PO Box 1072 Burlington, VT 05402 Tel: (802) 861-3023 phillip@encorerenewableenergy.com

For additional information regarding this process, including your commission's right to participate in the Public Utility Commission proceeding, please refer to the "Citizen's Guide to the Vermont Public Utility Commission's Section 248 Process," which can be found at https://puc.vermont.gov/document/citizen-guide-public-utility-commission.

#### **II. Project Description**

The Applicant is proposing a 2.5 MW solar project on property located off of Allen Street in Barre, Vermont. The array will occupy roughly 12 acres of the greater 45-acre parcel. The electricity generated by this Project will flow to GMP's electric grid.

The Site location, array footprint, and approximate property boundaries are shown in the preliminary site plan attached as Exhibit 1. Portland St is to the west and Allen St is to the east of the Project. In summary, the Project will consist of:

- Approximately 5,000 solar panels installed on ground-mounted racking systems across roughly 12 acres of the Site:
  - Coated with non-reflective glazing;
  - Approximately 10-15 feet off the ground at their highest point.
  - Modules are to be mounted on Fixed Tilt racking systems with rows running east-west
- A network of string inverters dispersed across the array connected with underground cables installed in protective conduit;
- A 7-8 ft agricultural style perimeter fence;
- Temporary laydown area for delivery and short-term storage of materials; and
- An approximate 430 ft extension of 3-phase power to the Site for interconnection into GMP's grid, from the existing three phase service on Allen St; and
- Necessary transformer(s) and associated interconnection equipment

#### **III. Site Selection and Consideration of Alternatives**

This site was selected because of the site's proximity to substation infrastructure, access to three phase transmission infrastructure, workable topography, and limited environmental impacts.

The applicant worked with its consultants to configure the Project in a way that would maximize the potential energy generation benefits while minimizing environmental and aesthetic impacts. The Applicant will continue working with all stakeholders prior to filing the CPG petition and thereafter to address any concerns.

#### IV. Construction & Transportation

The Applicant proposes to deliver materials for the Project using trucks, and state and local roads, which are accustomed to the type of traffic representative of the proposed daily delivery of materials. Deliveries will be made to a temporary construction staging area on the Site, located off the proposed access drive. Most transportation activity will occur during the construction phase, which would last between three and five months.

The Project is not expected to require oversize or overweight deliveries. Access to and from the Site will be restricted by perimeter fencing in order to secure the Site and prevent the public from entering the facility. All equipment associated with the Project will be installed in accordance with all applicable regulations and electrical codes.

#### V. Preliminary Impact Assessment

#### i. Aesthetics

In preparation for this 45-Day Notice, the Applicant engaged T.J. Boyle Associates of Burlington, Vermont to perform a preliminary review of potential aesthetic impacts resulting from the Project. The Project is proposed within an existing agricultural field and would be setback approximately 430 feet from Allen St, which is east of the Project.

Overall, preliminary findings by TJ Boyle indicated that the Project would not result in undue impacts to the aesthetic and scenic and natural beauty of the area. The Applicant will continue to work with the City of Barre, adjoining property owners, and T.J. Boyle Associates in order to address any potential aesthetic impacts. The Applicant will file the complete TJ Boyle aesthetic report, and final mitigation measures, where warranted, with the complete petition.

#### ii. Environmental

The Applicant has engaged VHB, Inc. to perform preliminary due diligence as well as detailed natural resource assessments and delineations, including both database and field surveys. Results of those studies will be provided in the final petition.

Given that the project is located within an existing agricultural field, the likelihood of impacts to most natural resources is low. VHB will conduct natural resource assessments, and impact analyses (where applicable) will be completed for criteria considered under Section 248 and as relevant to any additional necessary environmental permitting.

The Applicant will consult with state and federal agency staff as necessary pending results of detailed natural resource studies, which will inform Project design to avoid resources where possible and/or secure necessary permits, reviews, and approvals.

#### VI. Project Benefits

The Project is being developed in cooperation with GMP to provide locally generated renewable energy to a Vermont based GMP customer. The Project will contribute to the customer's achievement of its renewable energy objectives by providing a mechanism for the customer to procure locally generated renewable energy. The Project will also contribute to the achievement of GMP's and the State of Vermont's renewable energy objectives.

#### VII. Conclusion

The Project is not expected to result in undue adverse impacts to the applicable criteria. The Applicant looks forward to submitting the full Section 248 petition package, which will contain all of the information required by the PUC to evaluate the merits of the Project for potential award of a Certificate of Public Good and inform others of the Project's impacts and value.

The Applicant intends to file a Section 248 Petition and supporting materials with the PUC soon after the expiration of this 45-day notice period, which is expected to be no sooner than November 30<sup>th</sup>, 2022.

We look forward to receiving any input or suggestions you may have as we move through the Section 248 process. If you have any questions you may direct them to the Applicant by phone at 802-861-3023 or by email at <a href="mailto:phillip@encorerenewableenergy.com">phillip@encorerenewableenergy.com</a>.

Sincerely,

Phillip D. Foy General Counsel Encore Renewable Energy

Attachment 1 – Preliminary Site Plan Attachment 2 – Preliminary Natural Resources Map Attachment 3 – Representative Equipment Specifications 45-day Notice Pursuant to 30 V.S.A. § 248 I Love Cows Solar, LLC, Electric Generation Facility

#### Copy to:

Vermont Public Utility Commission 112 State Street Montpelier, Vermont 05620-2701

Department of Public Service James Porter, Director for Public Advocacy 112 State Street - Third Floor Montpelier, Vermont 05620-2601

Agency of Natural Resources Secretary's Office 1 National Life Drive, Davis 2 Montpelier, Vermont 05620-3901

Green Mountain Power 163 Acorn Lane Colchester, VT 05446

Central Vermont Regional Planning Commission 29 Main St, Suite 4 Montpelier, VT 05602

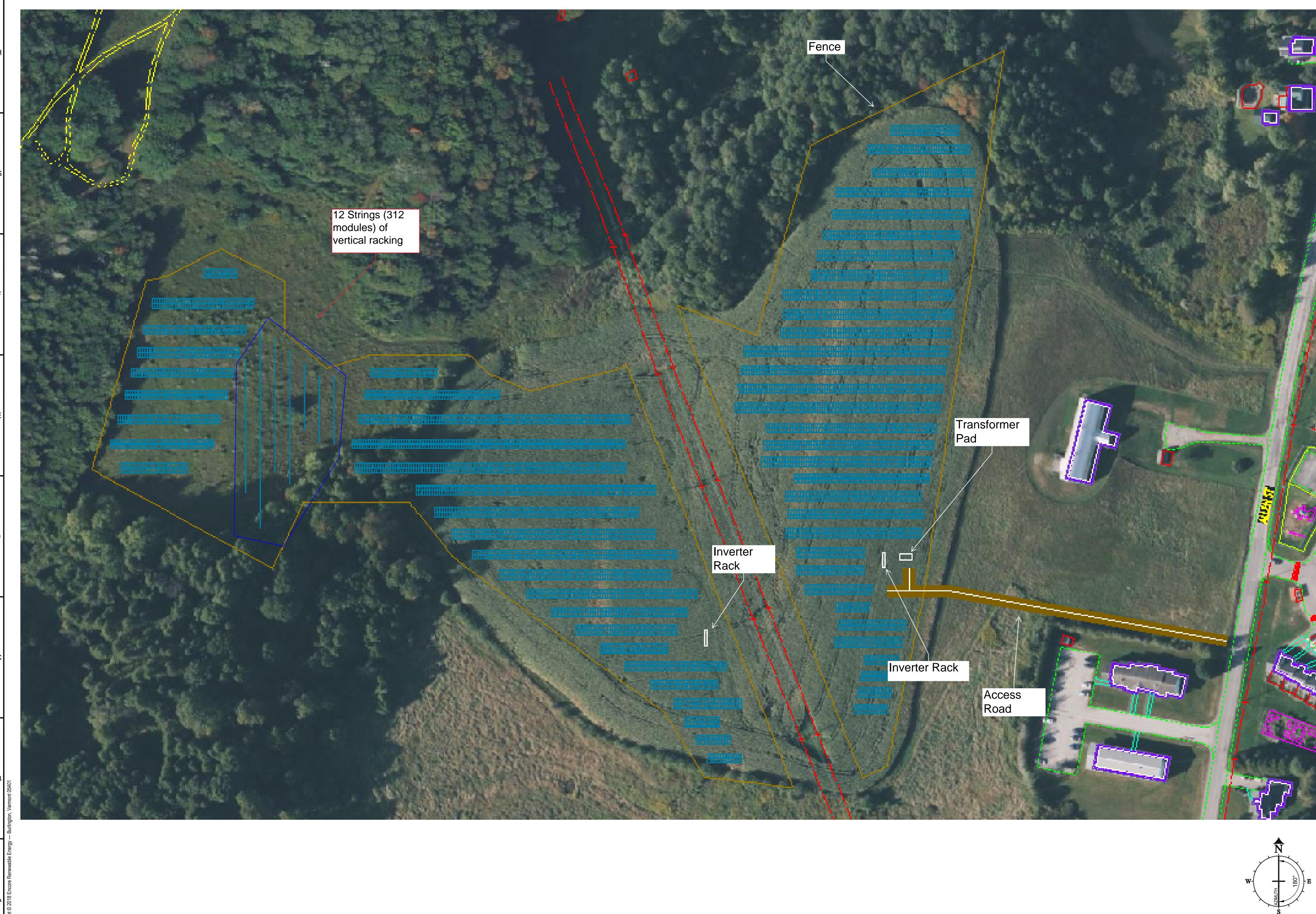
The Barre City Council 6 North Main Street PO Box 418 Barre, VT 05641

The Barre City Planning Commission c/o Janet E. Shatney, Director Planning, Permitting, & Assessing Services 6 North Main St. Ste 7 Barre, VT 05641

Natural Resources Board District #5 Environmental Commission 10 Baldwin Street Montpelier, VT 05633-3201 Agency of Agriculture and Food Markets Secretary Anson Tebbetts 116 State Street Montpelier, Vt 05620-2901

Encore Renewable Energy PO Box 1072 Burlington, VT 05402

Department of Historic Preservation Laura V. Trieschmann 1 National Life Drive Deane C. Davis Building, 6th Floor Montpelier, VT 05620-0501

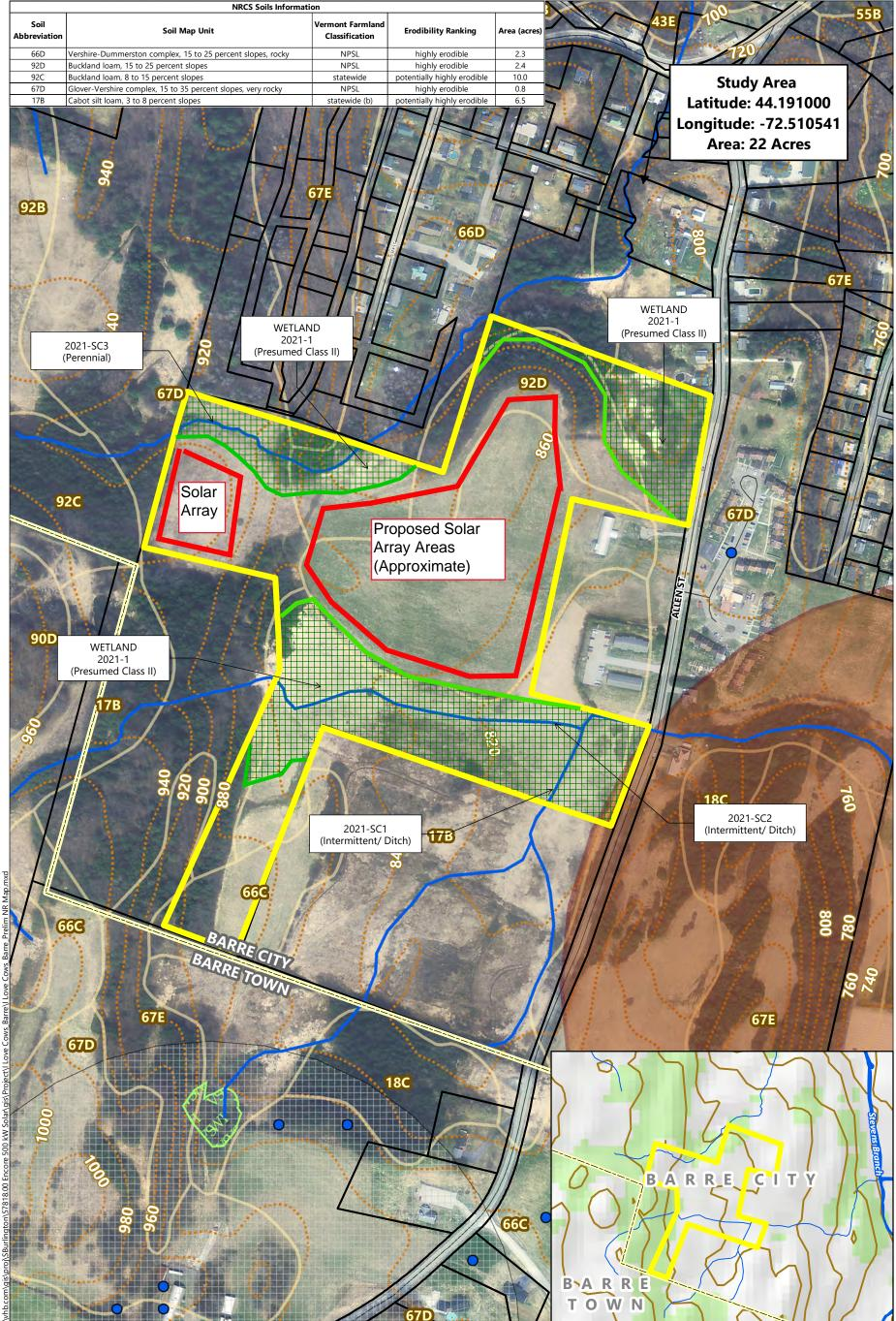


A1 SCALE: N/A

RENEWABLE ENERGY
H Leaders in Distributed Energy Generation. 110 Main Street, Suite 2E Purligaton, VT 05401
Burlington, VT 05401 802-861-3023 www.encorerenewableenergy.com
PROFESSIONAL SEAL     ENGINEER'S SEAL APPLIES TO DESIGN     OF STRUCTURAL COMPONENTS ONLY
G
l Love
Cows
Concept Plan
- Terr
Type Fenced Area
E FT 12.5 acres
Intrarow SpacingTiltAzimuthvariable25°180°
Module Rating / Count Astronergy
540W 6162
3.33 MW 2.475 MW
Interconnection Existing line Line Extension Site Extension
x ft y ft z ft
RELEASE RECORD
c
  18/4/2022
2     10/7/2022       -
B PROJECT INFORMATION
TITLE & ADDRESS: 91 Allen Street, Barre VT, 05641
ER PROJECT No.:
DRAWN BY: REVIEWED BY: LWK SHEET TITLE:
A Concept
SHEET NO.: <b>P-102</b>









Study Area (VHB) Approximate Wetland (VHB) Approximate Wetland Buffer (VHB) VSWI Wetland (ANR) VHD Stream (VCGI) Deer Wintering Area (ANR)\* Bear Habitat (FWD)\* Bear Crossing (FWD)\*

NHI Uncommon Occurrence (FWD) River Corridor (ANR)\* VHD Waterbody (VCGI)\* 0 Public Well (ANR)\* Private Well (ANR)  $\bigcirc$ FEMA Zone A (VHB/FEMA)\* Ground Water Protection Area (ANR)

Surface Water Protection Area (ANR)\*

\* Not present within map extent.

NRCS Soil Boundary (VCGI)

••••• 50' Contours (VCGI)

Interstate\*

US Highway\*

Town Road

State Highway\*

**Encore Renewable Energy** I Love Cows Solar Project

Barre, Vermont

#### **Preliminary Natural Resources Map**

Sources:

Background Imagery by VCGI (Collected in 2016) VCGI (Vermont Center for Geographic Information - Various Dates) ANR (Vermont Agency of Natural Resources - Various Dates) FWD (Vermont Fish and Wildlife Department - 2018) VHB (2021) Wetland Boundary is approimxate via desktop screening.



### 100/125kW, 1500Vdc String Inverters for North America



#### CPS SCH100/125KTL-DO/US-600

The 100 & 125kW high power CPS three phase string inverters are designed for ground mount applications. The units are high performance, advanced and reliable inverters designed specifically for the North American environment and grid. High efficiency at 99.1% peak and 98.5% CEC, wide operating voltages, broad temperature ranges and a NEMA Type 4X enclosure enable this inverter platform to operate at high performance across many applications. The CPS 100/125kW products ship with the Standard or Centralized Wire-box, each fully integrated and separable with AC and DC disconnect switches. The Standard Wire-box includes touch safe fusing for up to 20 strings. The CPS FlexOM Gateway enables communication, controls and remote product upgrades.

#### **Key Features**

- NFPA 70, NEC 2014 and 2017 compliant
- Touch safe DC Fuse holders adds convenience and safety
- CPS FlexOM Gateway enables remote FW upgrades
- Integrated AC & DC disconnect switches
- 1 MPPT with 20 fused inputs for maximum flexibility
- Copper and Aluminum compatible AC connections

- NEMA Type 4X outdoor rated, tough tested enclosure
- Advanced Smart-Grid features (CA Rule 21 certified)
- kVA Headroom yields 100kW @ 0.9PF and 125kW @ 0.95PF
- Generous 1.87 and 1.5 DC/AC Inverter Load Ratios
- Separable wire-box design for fast service
- Standard 5 year warranty with extensions to 20 years



100/125KTL Standard Wire-box



© CHINT POWER SYSTEMS AMERICA 2021/02-MKT NA





Model Name	CPS SCH100KTL-DO/US-600	CPS SCH125KTL-DO/US-600
DC Input		
Max. PV Power	187.5kV	
Max. DC Input Voltage	1500V	
Operating DC Input Voltage Range	860-1450	
Start-up DC Input Voltage / Power	900V / 25	UVV
Number of MPP Trackers	1	
MPPT Voltage Range <sup>1</sup>	870-1300	Vdc
Max. PV Input Current (Isc x1.25)	275A	
Number of DC Inputs	20 PV source circuits, pos. & neg. 1 PV output circuit, 1-2 terminations per po	
DC Disconnection Type	Load-rated D0	C switch
DC Surge Protection	Type II MOV (with indicator/remote signa	ling), Up=2.5kV, In=20kA (8/20uS)
AC Output		
Rated AC Output Power	100kW	125kW
Max. AC Output Power <sup>2</sup>	100kVA (111KVA @ PF>0.9)	125kVA (132KVA @ PF>0.95)
Rated Output Voltage	600Va	
Output Voltage Range <sup>3</sup>	528-660\	/ac
Grid Connection Type <sup>4</sup>	3Φ / PE / N (Neut	
Max. AC Output Current @600Vac	96.2/106.8A	120.3/127.0A
Rated Output Frequency	60Hz	
Output Frequency Range <sup>3</sup>	57-63H	Z
Power Factor	>0.99 (±0.8 adjustable)	>0.99 (±0.8 adjustable)
Current THD	<3%	
Max. Fault Current Contribution (1-cycle RMS)	41.47A	N
Max. OCPD Rating	200A	
AC Disconnection Type	Load-rated AC	C switch
AC Surge Protection	Type II MOV (with indicator/remote signa	ling), Up=2.5kV, In=20kA (8/20uS)
System		
Topology	Transforme	rless
Max. Efficiency	99.1%	
CEC Efficiency	98.5%	
Stand-by / Night Consumption	<4W	
Environment		
Enclosure Protection Degree	NEMA Typ	e 4X
Cooling Method	Variable speed c	ooling fans
Operating Temperature Range	-22°F to +140°F / -30°C to +60°C (d	lerating from +113°F / +45°C)
Non-Operating Temperature Range <sup>5</sup>	-40°F to +158°F / -40°C t	o +70°C maximum
Operating Humidity	0-100%	
Operating Altitude	8202ft / 2500m (n	o derating)
Audible Noise	<65dBA@1m a	and 25°C
Display and Communication		
User Interface and Display	LED Indicators, V	
Inverter Monitoring	Modbus RS	
Site Level Monitoring	CPS FlexOM Gateway (	1 per 32 inverters)
Modbus Data Mapping	SunSpec/0	
Remote Diagnostics / FW Upgrade Functions	Standard / (with Flex	OM Gateway)
Mechanical		
Dimensions (WxHxD)	45.28x24.25x9.84in (1150x616x250 39.37x24.25x9.84in (1000x616x250r	
Weight	Inverter: 121lbs / 55kg; Wire-box: 55lbs / 25kg (Standar	rd Wire-box); 33lbs / 15kg (Centralized Wire-box)
Mounting / Installation Angle	15 - 90 degrees from horizor	ntal (vertical or angled)
AC Termination	M10 Stud Type Terminal [3Φ] (Wire range:1/0A Screw Clamp Terminal Block [N	
DC Termination	Screw Clamp Fuse Holder (Wire range: #1 Busbar, M10 Bolts (Wire range: #1AWG - 50 #1AWG - 300kcmil CU/AL [2 terminations per pole	0kcmil CU/AL [1 termination per pole],
Fused String Inputs	20A fuses provided (Fuse values	of 15A or 20A acceptable)
Safety		
Safety and EMC Standard	UL1741-SA-2016, CSA-C22.2 NO.107.1-0	01, IEEE1547a-2014; FCC PART15
Selectable Grid Standard	IEEE 1547a-2014, CA	Rule 21, ISO-NE
Smart-Grid Features	Volt-RideThru, Freq-RideThru, Ramp-Rate, Spe	ecified-PF, Volt-VAr, Freq-Watt, Volt-Watt
Warranty		
Standard <sup>6</sup>	5 years	3
Extended Terms	10, 15 and 20	) years

1) See user manual for further information regarding MPPT Voltage Range when operating at non-unity PF
2) 'Max. AC Apparent Power' rating valid within MPPT voltage range and temperature range of -30°C to +40°C (-22°F to +104°F) for 100KW PF ≥0.9 and 125KW PF ≥0.95
3) The "Output Voltage Range" and "Output Frequency Range" may differ according to the specific grid standard.
4) Wye neutral-grounded, Delta may not be corner-grounded.
5) See user manual for further requirements regarding non-operating conditions.
6) 5 year warranty effective for units purchased after October 1st, 2019.

# AstroTwins<sup>™</sup> Enjoy the Energy of the Universe



#### COMPREHENSIVE CERTIFICATES




First solar company which passed the TUV Nord IEC/TS 62941 certification audit.

# 520W~540W

P-type Monocrystalline PV Module CHSM72M(DG)/F-BH Series (182)

CHSM72M(DG)/F-BH is bifacial module with white glazed glass



#### **KEY FEATURES**



#### OUTPUT POSITIVE TOLERANCE

Guaranteed 0~+5W positive tolerance ensures power output reliability.



#### **EXCELLENT WEATHER RESISTANCE**

Reduces the cell micro-crack and extended product warranty.



#### **BIFACIAL POWER**

The backside makes use of the reflected and scattered light from the surroundings, the modules can yield up to 5%~25% power more, depending on the albedo.



**CNAS** 

#### REDUCE INTERNAL MISMATCH LOSS

Reduces mismatch loss and improves output.



#### APPLICABLE FOR MULTI DIFFERENT ENVIRONMENTS

The wide range of applications, such as BIPV, vertical installation, snow area, high humidity area and strong sandstorm area, etc.



#### SNAIL TRAIL RESISTANCE

Reduces the probability of snail trails with zero water vaper transmittance.



Preliminary For Global Market

#### ELECTRICAL SPECIFICATIONS

Power rating (front)	520	Wp	525	Wp	530	Wp	535	Wp	540	Wp
Testing Condition	Front	Back	Front	Back	Front	Back	Front	Back	Front	Back
STC rated output (Pmpp/Wp)*	520	364	525	368	530	371	535	375	540	378
Rated voltage (V <sub>mpp</sub> /V) at STC	41.26	41.31	41.43	41.48	41.60	41.65	41.76	41.81	41.93	41.98
Rated current (Impp/A) at STC	12.60	8.82	12.67	8.87	12.74	8.92	12.81	8.97	12.88	9.01
Open circuit voltage (V∞/V) at STC	49.10	49.05	49.30	49.25	49.50	49.45	49.70	49.65	49.90	49.85
Short circuit current (Isc/A) at STC	13.32	9.22	13.40	9.27	13.48	9.33	13.57	9.39	13.66	9.45
Module efficiency	20.3%	14.2%	20.5%	14.4%	20.7%	14.5%	20.9%	14.7%	21.1%	14.8%
Temperature coefficient (Pmpp)		- 0.350%/°C								
Temperature coefficient (Isc)					+0.04	5%/°C				
Temperature coefficient (Voc)					- 0.27	0%/°C				
Nominal module operating temperature (NMOT)					45±	2°C				
Maximum system voltage (IEC/UL)					1500	DV <sub>DC</sub>				
Number of diodes					3	3				
Junction box IP rating					IP	68				
Maximum series fuse rating					30	А				
STC: Irradianaa 1000W/m <sup>2</sup> Call Tamparat	uro 25°C	0.04-4	F							

STC: Irradiance 1000W/m<sup>2</sup>, Cell Temperature 25°C, AM=1.5

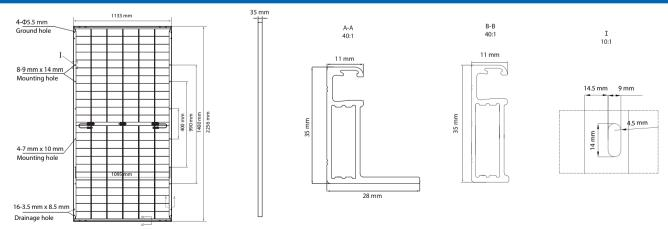
ELECTRIC	AL SPECIFI	CATIONS (In	tegrated power)	)	
P <sub>mpp</sub> gain	Pmpp	V <sub>mpp</sub>	Impp	Voc	lsc
5%	557 Wp	41.60 V	13.38 A	49.50 V	14.16 A
10%	583 Wp	41.60 V	14.02 A	49.50 V	14.83 A
15%	610 Wp	41.61V	14.65 A	49.51 V	15.50 A
20%	636 Wp	41.61 V	15.29 A	49.51 V	16.18 A
25%	663 Wp	41.61 V	15.92 A	49.52 V	16.85 A

Electrical characteristics with different rear power gain (reference to 530 W)

MECHANICAL SPECIFICA	TIONS
Outer dimensions (L x W x H)	2256 x 1133 x 35 mm
Frame technology	Aluminum, silver anodized
Glass thickness	2.0 mm
Cable length (IEC/UL)	Portrait: 300 mm Landscape: 1400 mm
Cable diameter (IEC/UL)	4 mm² / 12 AWG
<sup>①</sup> Maximum mechanical test load	5400 Pa (front) / 2400 Pa (back)
Connector type (IEC/UL)	MC4 compatible

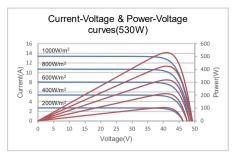
<sup>©</sup> Refer to Astronergy crystalline installation manual or contact technical department. Maximum Mechanical Test Load=1.5×Maximum Mechanical Design Load.

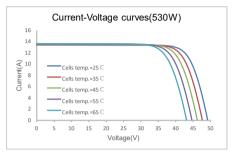
#### MODULE DIMENSION DETAILS



© Chint Solar (Zhejiang) Co., Ltd. Reserves the right of final interpretation. please contact our company to use the latest version for contract.

#### CURVE





PACKING SPECIFI	CATIONS
<sup>1</sup> Weight (module only)	32.3 kg
<sup>2</sup> Packing unit	31 pcs / box
Weight of packing unit (for 40'HQ container)	1040 kg
Number of modules per 40'HQ container	620 pcs

© Tolerance +/- 1.0kg © Subject to sales contract

### 2022-11

### FY23 Municipal Resolution for Municipal Planning Grant

WHEREAS, the Municipality of \_\_\_\_\_\_ is applying for funding as provided for in the FY23 Budget Act and may receive an award of funds under said provisions; and

**WHEREAS,** the Department of Housing and Community Development may offer a Grant Agreement to this Municipality for said funding; and

WHEREAS, the municipality is maintaining its efforts to provide local funds for municipal and regional planning purposes or that the municipality has voted at an annual or special meeting to provide local funds for municipal and regional planning purposes,

#### Now, THEREFORE, BE IT RESOLVED

- 1. That the Legislative Body of this Municipality enters into and agrees to the requirements and obligations of this grant program including a commitment to match funds.
- 2. That the Municipal Planning Commission recommends applying for said Grant;

(Name of Planning Commission Chair)	(Signature)

3a. That (Name)\_\_\_\_\_\_Title\_\_\_\_\_\_

who is either the Chief Executive Officer (CEO), as defined by 10 VSA §683(8), or is a Select Board Member, the Town Manager, the City Manager, or the Town Administrator, is hereby designated to serve as the Municipal/Authorizing Official (M/AO) for the Grant Electronic Application and Reporting System (GEARS), and to execute the Grant Agreement and other such Documents as may be necessary to secure these funds.

3b. (Alternate Authorizing Official for redundancy)

That (Name)\_\_\_\_\_\_Title\_\_\_\_\_\_Title\_\_\_\_\_\_

who is either the Chief Executive Officer (CEO), as defined by 10 VSA §683(8), or a Select Board Member, is the Town Manager, the City Manager, or the Town Administrator, is hereby designated to serve as the Municipal/ Authorizing Official (M/AO) for the Grant Electronic Application and Reporting System (GEARS), and to execute the Grant Agreement and other such Documents as may be necessary to secure these funds.

3c. That (Name) \_\_\_\_\_\_Title\_\_\_\_\_

is hereby designated as the Grant Administrator, the person with the overall Administrative responsibility for the Municipal Planning Grant program activities related to the application, and any subsequent Grant Agreement provisions.

Passed this \_\_\_\_\_\_ day of \_\_\_\_\_\_, \_\_\_\_\_.

(For rural towns or consortia only) The regional planning commission will serve as agent for the municipality or consortium. (Check the box if the municipality authorizes its regional planning commission to prepare the application, support grant administration and be exempt from competitive selection if serving as project consultant.)

(name)	LEGISLATIVI	E BODY	(signature)

### INSTRUCTIONS FOR RESOLUTION FORM

- A. The Legislative Body of the Municipality must adopt this resolution or one that will have the same effect. This Form may be filled in or the adopted Resolution may be issued on municipal letterhead, filling in the name of the municipality, the Legislative Body (e.g. Selectboard), and the name and title of the Municipal/ Authorizing Official(s) (M/AOs); and the Grant Administrator.
- Β. Following formal adoption, a majority of the legislative body must sign the Resolution. The Chair of the Planning Commission must also sign upon endorsement by vote of the Planning Commission.
- C. This form must be either uploaded to the online application or grant, or mailed to:

Municipal Planning Grant Program Department of Housing and Community Development One National Life Drive, Sixth Floor Montpelier, VT 05620-0501

- D. If mailed, an electronic copy of the submitted Resolution document will be uploaded by DHCD staff and available online.
- E. Please note that the designated Municipal/Authorizing Official(s) and Grant Administrator must also register for an account in the online grants management system, if they have not done so already, before the application can be considered complete.

**CONSORTIUM APPLICATIONS:** For a consortium, each municipality must complete a separate Resolution form. All municipalities in a consortium must designate the same Municipal/Authorizing Official(s) and grant Administrator.

### **MUNICIPAL PLANNING GRANT FY23 APPPLICATION GUIDE**

This guide is designed to help applicants prepare competitive applications. Applicants can: 1) see each application question – column on the left, 2) find guidance on answering the question – center column, 3) understand how the response will be evaluated and scored – right columns, and 4) view sample responses illustrating the diversity of projects the grant program can support. Please use this guide in Microsoft Word format to create a draft application. Copy and paste your narrative responses into the online application in GEARS later.

### SUMMARY & NARRATIVE FORM

#### **Section 1: APPLICANT INFORMATION**

Sectio			
Questions	Advice for Applicants	Evaluation Criteria	Scoring
<ul> <li>1.1 Type of Application. Is this an application from a group of municipalities (consortium) or an application from a single municipality?</li> <li>□ consortium (group) application</li> <li>☑ single municipality application</li> </ul>	<ul> <li>Municipalities can apply individually or as a group of municipalities (consortium).</li> <li>Certain questions below will only apply to the application type selected here, and the online GEARS" form is programmed to show only those questions that apply.</li> </ul>	✓ Quality check by DHCD	
<b>1.2</b> <u>Single Municipality</u> Applicant. If a single municipality application, select name of the applicant municipality. select from drop down menu in online application	<ul> <li>Select the official name of the municipality from the alphabetical drop- down starting with "Town of," "Village of" or "City of.".</li> </ul>	✓ Quality check by DHCD	
<ul> <li>1.3 <u>Single Municipality</u> Rural Town Status. If a single municipality application, is the municipality a rural town?</li> <li>□ yes</li> <li>☑ no</li> </ul>	<ul> <li>Rural towns are defined in statute as municipalities with populations below 2,500 as of the last census.</li> <li>Unsure if the municipality qualifies as a rural town? See definition and list <u>here</u>.</li> </ul>	✓ Eligibility verified by DHCD	
<ul> <li>1.4 <u>Single Municipality</u> Agent Status. If a single municipality, will the regional planning commission (RPC) serve as agent for this rural town project?</li> <li>yes</li> <li>no</li> </ul>	<ul> <li>RPCs may serve as agents to rural towns to assist with the application and project; however, the municipality must serve as the financial/fiscal manager.</li> <li>If a rural town receives a grant and has not identified the RPC as agent, consultants must be selected</li> </ul>	✓ Eligibility verified by DHCD	
	competitively, unless a waiver is approved by DHCD.		

1.5 <u>Consortium</u> Lead Municipality. If a consortium application, select the lead municipality for consortium. select from drop down menu in online application	<ul> <li>Select the official name of the lead municipality.</li> <li>Consortium applications must identify a lead municipality to serve as the fiscal agent and primary project manager.</li> </ul>	✓ Quality check by DHCD	
<b>1.6</b> Consortium Partner Municipalities. If a consortium application, select all partner municipality applicants in consortium.select from drop down menu in online application	<ul> <li>Select the official name of the municipalities from the alphabetical drop- down starting with "Town of," "Village of" or "City of.".</li> <li>All partner municipalities in a consortium must have an RPC-confirmed planning process and ATTACH a resolution signed by each legislative body.</li> </ul>	✓ Quality check by DHCD	
<ul> <li><b>1.7</b> <u>Consortium</u> Agent Status. If a consortium application, will the regional planning commission (RPC) serve as the municipal agent for this consortium project?</li> <li>yes</li> <li>no</li> </ul>	<ul> <li>RPCs may serve as a "municipal agent" for a consortium to support inter- municipal and regional cooperation; however, the lead municipality must serve as the financial/fiscal manager.</li> <li>As agent, the RPC is expected to prepare the application, support grant administration, and can be exempt from competitive selection if serving as a project consultant.</li> <li>If a consortium receives a grant and has not identified the RPC as agent, consultants must be selected competitively, unless a waiver is approved by DHCD.</li> </ul>	✓ Quality check by DHCD	
	PROJECT DESCRIPTION & LO		
Questions	Guidance to Applicants	DHCD Evaluation Criteria	Scoring
<b>2.1 Project Type.</b> Please identify the project type:	Select project type from drop-down options for ongoing reporting purposes.	✓ Quality check by DHCD	

select from dropdown menu in online application Municipal Plan Zoning & Subdivision Bylaw Planning for Designated Area Infrastructure or Capital Improvement Planning Natural Resource Planning Flood Resilience Planning If other, specify: [here] (65 space character limit) 2.2 Project Title. Name the project as concisely as possible.	The project title will be used in the grant agreement and program announcements if funded.	✓ Evaluated under "application quality"
Response: [enter title here] (80 character limit)		Sample Response: Revolving Loan Fund & Technical Assistance for Downtown Façade & Signage Improvements
<b>2.3 Project Subtitle.</b> Provide a very brief statement of what the project will accomplish and produce.	<ul> <li>This description will be used in MPG program marketing materials if this grant is funded.</li> </ul>	✓ Evaluated under "application quality"
Response: [enter project subtitle here] (250 space character line in the second	mit)	<b>Sample Response:</b> The town will develop a village senior housing action plan, providing a framework to expand affordable choices for healthy and active aging in place.
<b>2.4 Project Description.</b> Provide an overall summary of the 1) issue, 2) approach to solving the problem, 3) project deliverables, and 4) intended long-term outcomes.	<ul> <li>Consider writing this summary last, since it draws on more detailed responses below.</li> </ul>	<ul> <li>✓ Evaluated under "application quality"</li> </ul>
Response: [enter project description here] (2,500 space chara	cter limit)	<b>Sample Response:</b> The past two years have impacted downtown and changed the mix of small retailers, personal service providers, overnight lodging, restaurants, and office space. 20% of main street businesses have changed business or remain vacant and in a quick situational survey, 25% of building owners are considering a sale or use changes. This project will organize community members and affected businesses to collectively identify high-impact and quickly implementable ideas for downtown economic adaptation including Main Street zoning updates. This project's outreach will inform the production of a rapid, action-oriented strategy for stakeholder leaders to own and implement. Half of the grant budget will be committed to implementing one or more actions The project's strategic outcomes include

		supports and sustains local businesses, re-connect downtown social capital, renews local consumer s and buy-local first values, and allowances and encouragement of more downtown housing throu adaptive re-use.	spending
<b>2.5 Project Location.</b> Describe the geographic area(s) the project will address.	<ul> <li>Briefly describe the project's area of focus, such as: entire town, watershed, planning area, zoning district(s), a specific site, etc.)</li> <li>For projects not defined by municipal or state designation boundaries, ATTACH any available images in the online Attachments Form to illustrate the project location, such as a map or photo that helps reviewers become familiar with the project's location and conditions.</li> <li>Examples: entire town, planning area, zoning district(s), a specific site, etc.</li> </ul>	<ul> <li>✓ Evaluated under "application quality"</li> <li>□ Is the project area clearly defined, explained, pictured, and/or mapped?</li> </ul>	
Response: [enter location description here] (250 space charac	cter limit)	<b>Sample Response:</b> The bylaw amendment proj focus on changes to the M1, M2, and M3 Zoning I (see linked zoning map).	
Section			
Jection	<b>3: PLANNING STATUS ELIGIE</b>	BILITY	
Questions	3: PLANNING STATUS ELIGIE Guidance to Applicants	BILITY DHCD Evaluation Criteria	Scoring
			Scoring
Questions         3.1 Single Municipality Plan Status. If a single municipality application, does the municipality have an adopted municipal plan?         yes (please enter the adoption date in response below)	Guidance to Applicants Unless applying to create a plan approvable by the RPC, municipality must have an adopted plan to be eligible for funding.	DHCD Evaluation Criteria	Scoring
Questions         3.1 Single Municipality Plan Status. If a single municipality application, does the municipality have an adopted municipal plan?         yes (please enter the adoption date in response below)         no	Guidance to Applicants Unless applying to create a plan approvable by the RPC, municipality must have an adopted plan to be eligible for funding.	DHCD Evaluation Criteria ✓ Eligibility verified by DHCD	Scoring

<ul> <li>3.3 Single Municipality Funding Status. If a single municipality application with an unconfirmed plan, has the municipality voted at an annual or special meeting to provide local funds for municipal and regional planning purposes?</li> <li>yes</li> <li>no</li> </ul>	<ul> <li>Question will only appear in online form if answer to 3.2 is "no".</li> <li>Municipality must allocate local funds for planning purposes to be eligible for funding. (This is a prerequisite to obtaining a confirmed planning process.)</li> </ul>	✓ Eligibility verified by DHCD	
<ul> <li>3.4 <u>Consortium</u> Plan Status. If a consortium application, do all municipalities have an adopted municipal plan?</li> <li>yes (list municipalities plan adoption dates below)</li> <li>no</li> </ul>	Consortium municipalities must have an adopted plan to be eligible for funding. List each municipality's plan adoption date in response.	✓ Eligibility verified by DHCD	
Response to "yes": [enter municipal plan adoption dates fo	<mark>r each town here: mm/dd/yyyy]</mark> (200	Sample Response: Town of Mountain (08/01/20	
space character limit) 3.5 Consortium Confirmation Status. Do all municipalities have a local planning process confirmed by the RPC(s)? yes no	<ul> <li>Consortium municipalities must have an RPC-confirmed planning process.</li> <li>Applicants are not required to attach an RPC confirmation letter.</li> </ul>	of Hill (01/12/2019), and Town of Valley (9/20/202 ✓ Eligibility verified by DHCD	21).
Section	n 4: PROJECT READINESS & N	IEED	
Questions	Guidance to Applicants	DHCD Evaluation Criteria	Scoring
<b>4.1 Project Issue &amp; Urgency.</b> What timely community issue(s), problem(s), challenge(s), or obstacle(s) will the project address?	<ul> <li>Be specific; competitive applications clearly and thoroughly explain the specific problem(s) the community is working to solve.</li> </ul>	<ul> <li>Is the issue clearly explained?</li> <li>Has the issue been studied and documented?</li> <li>Is there an urgency to the issue?</li> </ul>	5 points
Response: [enter draft response here] (2,500 character limit)		<b>Sample Response:</b> Valley City's Municipal Plan d concerns about underinvestment and health/safet City's oldest housing stock. The local realtors repor decrease in interested buyers for larger, older hom Grand List analysis from 2017 indicates that the Cit war (1945) housing stock represents 43% of the cit and this pre-war stock shows negative assessment 9%) over the past 10 years. The City does not have	ty for the rt a nes. A ty's pre- ty's total growth (-

4.2 Funding Need. What other funding sources, if	<ul> <li>MPG funding is limited and if other</li> </ul>	code and relies on State Dept. of Public Safety and <u>code</u> standards; 84% of the City's health officer rer enforcement calls originate from this older housing which has substantial environmental and mechanic hazards. Further, landlords whose tenants pay the bills are not investing in efficiency improvements. Community leaders are concerned about domino disinvestment, where owners constrain how much they are willing to put into a property they may no and potential buyers look elsewhere. If assessmen continue, the City will be forced to make an estima in cuts to services and capital maintenance program years. An MPG will help the City develop a strategy reverse trends that threaten the long-term solveno stability of these historic neighborhoods.	ntal code g, a lot of cal e energy money ot recoup, ot trends ated \$1M ms in three y to
any, were considered, and why is the MPG program the best source to fund this project?	<ul> <li>funding is available for your project</li> <li>explain why the MPG is the best choice for</li> <li>this work.</li> <li>In general, other funding is available to</li> <li>fund project design and constructions but</li> <li>MPG is one of the rare sources of grants</li> <li>for planning.</li> <li>If you're unsure about other potential</li> <li>funding opportunities for your project,</li> <li>review this list or check with your RPC.</li> </ul>	<ul> <li>with another grant program?</li> <li>Does the answer explain why an MPG is needed to do the project?</li> <li>Will this project fill funding gaps or open opportunities for subsequent implementation funding?</li> </ul>	points
Response: [enter draft response here] (2,000 space character l	imit)	<b>Sample Response:</b> The village is the heart of our town, but business growth and housing opportunit stifled by the lack of a sewer system. For some yea have explored State and Federal funding sources for to work towards a solution to this problem, but we found that existing funding sources are primarily for engineering services. Our town is not yet ready to into an engineering feasibility study. Before taking we need to better understand the options for wast treatment and what specific wastewater problems property owners face and then engage and educat community about wastewater solutions. We will not multidisciplinary consultant or team to help us frar issues before we seek funding for a feasibility study.	ties are ars, we or funding have or hiring launch that step, tewater our village te the eed a me the

		Currently, the MPG is one of the few programs that for this type of pre-engineering planning.	t helps pay
4.3(a) Municipal Plan Project Readiness. If the application is for a municipal plan adoption or amendment project, how will the project address the issues described earlier and any recommendations made by the RPC to bring the municipal plan into compliance with statutory requirements?	<ul> <li>MPG funding is only available for plan projects that intend to comply with Vermont statute through RPC- confirmation</li> <li>Applicants may ATTACH the RPC's plan consultation report online in the <i>Attachments Form</i>; this is not required.</li> <li>Plan updates that occur mainly because a plan is expiring or for routine updates, will be less competitive than those that propose to address well-documented local concerns.</li> <li>Plan updates should incorporate any prior plans and studies to promote coordinated and comprehensive planning.</li> </ul>	<ul> <li>Does the response demonstrate a need that goes beyond the need to maintain a current plan or re-adopt an expired plan?</li> <li>Does the project help address a pressing need or important change in the community?</li> <li>Does the project address recommendations by the RPC to bring the plan into compliance with statutory requirements?</li> </ul>	5 points
Response for Municipal Plan Projects: [enter draft response		Sample Response: Since the last municipal plan the town has completed several planning initiative: including: a <u>stormwater master plan</u> , a <u>Vermont Co</u> <u>Rural Development community visit</u> , four scoping s transportation improvements, a walk/bike audit, a Street master plan. As described above, these plan studies have advanced the 2012 plan, and provided with better data, but they have also created some inconsistency and confusion about the Town's offic – in some cases resulting in avoidable appeals and projects spread too thin to be effectively rolled out new free-standing plan has fragmented the limited bandwidth available for implementation. The Town strives to provide a clear, consistent predictable policy environment as budgets and dev projects are proposed and will use this project to ir and re-prioritize recent work into a single, coordina municipal plan. To achieve this, each free-standing implementation recommendations will be collated spreadsheet and grouped into similar categories (to combined, when possible). Each goal, policy, and a be analyzed for consistency: with each other, the e municipal plan, and with state statute prior to bein according to priority. All prior planning documents	s, buncil on studies for and a Main hs and d the town cial policy public t. Each t c, and velopment htegrate ated plan's into a o be ction will existing ng ranked

		referenced in the new municipal plan and highest- priorities will be integrated into the implementation with relevant data, tables, figures, and images from work. The project will also bring the plan into comp with Title 117's forest integrity statutory requirem address the recommendations made by the RPC in consultation report attached to the application.	on program n prior pliance <u>ents</u> and
4.3(b) Municipal Plan Implementation Project Readiness. If the application is for a project that implements the municipal plan, how is the proposed project identified as an important implementation action in the adopted municipal plan?	<ul> <li>Implementation proposals that are clearly prioritized in the municipal plan are more likely to be competitive.</li> <li>For longer responses, applicants may ATTACH a compilation in the Attachments Form online offering extra context for relevant municipal plan policies, actions, objectives, goals, etc. Do not upload the whole plan.</li> </ul>	<ul> <li>Does the response include specific plan language with citations?</li> <li>Does the adopted municipal plan clearly identify and support the implementation project?</li> </ul>	5 points
Response for Implementation Projects: [enter draft respons		<b>Sample Response:</b> The Town's Comprehensive F includes seven policy actions for the next <u>Unified</u> <u>Development Regulations</u> amendment. Combined, bylaw updates will help advance the town's goal to housing opportunities in the village. The specific la the policies and actions (with citations) are include attachment and summarized as follows: 1) address issues that reduce privacy conflicts between adjace and low density districts, 2) expand administrative minor subdivision and boundary line adjustments to review timeline, hearing costs, and total labor, 3) a administrative review of up to four-unit residential in the central zoning districts to expand increment scale, local housing development, 4) reduce diment standards that make a majority of the historic villa principal structures non-conforming by recognizing historic development pattern as a legal pattern, 5) implement dimensional or form-based alternatives minimum lots size and density maximums in district municipal wastewater service, 6) reduce parking m and expand shared, on-street parking – adding stre standards that calm traffic and improve the safety walkability of new developments, and 7) add high standards to the Unified Regulations to provide the	, these o improve inguage of ed in an s buffering ent high e review of to shorten allow I buildings al, small- isional ge's g the s to cts by ninimums eetscape and way access

<b>4.4 Other Background (Optional).</b> Are there any additional community efforts or activities leading up to this application that would provide extra context for this project?	<ul> <li>Sometimes a pressing need arises outside of the regular 8-year municipal planning cycle that spurs action; explain other applicable background here.</li> <li>Examples: a recent community forum, a new recreation master plan, <u>Safe Routes</u> to School Walk Audit, or a community survey.</li> </ul>	<ul> <li>customers a combined access/zoning permit – instaseparate permits.</li> <li>✓ Evaluated and scored under plan or implementation scores above</li> <li>□ Have additional and complimentary community efforts or activities helped inform this project?</li> </ul>	tead of two
Response: [enter draft response here] (2000 space character I         4.5 Project Overlap. If a municipality received an         MPG last year or the project is part of a larger or         phased project explain how the project relates and         the capacity to complete the proposed project.         Inot applicable (single project with no overlap)		Sample Response: In 2018 the Town participate Town Forest Recreation Planning Initiative. This p identified ways to make stronger connections betw Town Forest and local commerce that the current plan and capital improvement plan did not anticip adopted three years ago. Integrating these active transportation and economic development priorit planning & funding framework is an urgent need a businesses and new entrepreneurs seek to capture the recreation economy and the Town works to es multi-use pathway and right of way connection be village center, town forest, and the regional rail tra ✓ Last year's MPG funding status verified by DHCD. □ If applicable, is the sequencing sensible, and does the applicant have the capacity to successfully complete the project within 22 months?	rocess ween the municipal ate when ies into our is local e growth in stablish a etween the
Response: [enter draft response here] (1,500 space character	phased, contact program staff.	<b>Sample Response:</b> The Village received MPG furyear for the first phase of a 2-phase project to upor subdivision regulations and public works specificat context-specific <u>complete streets</u> standards. These are co-managed by a joint committee of the plann commission and selectboard and led by the town administrator. Phase 1 is on target to be finished and budget, and funding for phase 2 funding will a	late the tions for e projects ling on time

		Village to seamlessly complete the project and pro the ordinance adoption process.	ceed to
<b>4.6 Project Management.</b> How will the project and consultant be managed and who will make decisions about the process and final products?	<ul> <li>Collaborative planning projects often succeed or fail based on the ability of a person or group to lead the project and make effective decisions.</li> <li>A responsive project manager with an engaged and representative steering committee is a key success factor.</li> </ul>	<ul> <li>Has a person and/or group been identified to manage the consultant and champion the project?</li> <li>Is the project management structure adequate for the type of project proposed?</li> <li>Do decision-makers represent diverse stakeholders in the community?</li> </ul>	5 points
Response: [enter draft response here] (1,500 space character l	limit)	<b>Sample Response:</b> With limited staff, our small the heavily on volunteers and orderly meetings to comprojects on time and budget. This project will be lesspecial, 5-member task force comprised of represent the planning commission and selectboard, and local stakeholders appointed by the selectboard, including renter, a recent college graduate, a working parent force will be chaired by an 11-year member of the commission and retired project manager. The chain conduct weekly check-ins with the planning consult provide monthly updates to the selectboard chair and clerk. The task force will meet twice a month. The work with a local volunteer to maintain the project and online shared drive – and ensure that consultate materials are made available, reviewed, and commupon by task force members prior to each meeting deadlines. The final product will be presented to the commission and selectboard for review and approximates and selectboard f	applete ed by a entatives of al ing a t. The task planning r will ltant and and town chair will t webpage int hented g to meet he planning
Section 5: PUB	LIC OUTREACH & PROJECT P	-	
	Guidance to Applicants	DHCD Evaluation Criteria	Scoring
<b>5.1 Public Outreach</b> . What public participation methods will the project use to engage the participation of the broader public, <i>especially commonly under-served and under-represented populations in the community</i> ?	<ul> <li>Planning projects are more successful when there is sustained public outreach throughout a project.</li> <li>Engagement needs and timing differ by project and appropriate levels of participation vary. DHCD offers engagement pointers <u>here</u>.</li> <li>Indicate how many people you expect to engage in the project.</li> </ul>	<ul> <li>Does response identify any under-served, historically discriminated, or under-represented populations in the community and propose effective ways to meet the needs of harder-to- reach stakeholders?</li> <li>Are the outreach activities described here included in the work plan and sufficiently budgeted below?</li> <li>Are the activities aligned with the community</li> </ul>	10 points

	• Example Techniques: demonstration projects, <u>charettes</u> , design workshops, engaging people at existing community events, project website, and social media	<ul> <li>and project: relevant, well-timed, meaningful,</li> <li>and multi-venue?</li> <li>Does the response say how many people will</li> <li>be engaged?</li> <li>Does the project include any innovative</li> <li>methods or explain why the methods selected</li> <li>will be effective?</li> </ul>	
Response: [enter draft response here] (2000 space character li	mit)	Sample Response: This project will feature a rap planning (charette) process to design gateway imp and public art concepts for key village focal points gateways. <u>Charettes</u> are an intensive way to educa involve the public in the design process. Building u charette, partners will issue a press release, area re will receive a mailer. The event will be supported b Town, School District, historic society, and artists g be run by a planner, landscape architect, and artist preparing quick visual renderings for use in a follow survey that identifies the community's <u>visual prefe</u> The two-day charette will be held in tandem with t School's annual art fair, attended by approximately people. Past efforts have shown that involving you complimentary event is an effective way to engage represented stakeholders in local community plann including working parents. We expect this engagen grow community support and publicity for a <u>Better</u> <u>Grant</u> t to implement the most popular ideas, inclu application to the <u>Vermont Arts Council Animating</u> Infrastructure Grant Program.	rovements and ate and up to the esidents by the guild – and t skilled at w-up web erences. the y 450 uth at a e under- ning, ment will r Places uding an
<b>5.2 Project Partnership &amp; Support.</b> In addition to the Selectboard and Planning Commission's resolution of support, please explain and provide evidence of organizational partnership and community support for the project.	<ul> <li>Planning projects are more successful when they begin with community support and are done in partnership with organizations outside the municipality.</li> <li>Projects that involve regulatory oversight by State agencies (such as the Agency of Transportation) must identify those agencies as partners for coordination.</li> <li>Applicants may ATTACH up five pages as a single document in the online Attachments Form, including: letters of support, meeting minutes, or other</li> </ul>	<ul> <li>Does the project have documented support and/or partnership from relevant stakeholders and partners ready to help it succeed, such as the conservation commission, the business community, local schools, regional organizations, a local non-profit, or other key leaders in the community?</li> <li>Are identified partners included in the work plan or invested in the local match?</li> <li>Is there evidence of coordination and partnership with state agencies likely to have regulatory oversight?</li> </ul>	10 points

	documents showing community support for the project.		
for the project.         Response: [enter draft response here]         (2000 space character limit)		<b>Sample Response:</b> River Town's community lead been impressed by nearby Lake City's revitalization by capital investments envisioned through a down master plan. River City's local chamber of commen- trails group, artist guild, and historic society appro- Town to partner on a preparing a streetscape impre- plan that integrates the Project for Public Spaces " <u>10</u> ", an approach we learned about at the recent V Downtown Conference. River Town's plan of action promote civic pride, playful programming, and creat "destination" sense of place that attracts new econd development opportunities, including the Town's filt crowdsourced funding for a project. These four orgenthus instically endorse this project (see attached and have each committed \$250 to the local match directors have also volunteered to serve on a projec committee.	n, spurred town ce, rails-to- ached the rovement <u>Power of</u> /ermont on will ate a nomic first use of ganizations letters) . Their
Sect	ion 6: STATEWIDE PRIORITIE	S	
Questions	Guidance to Applicants	DHCD Evaluation Criteria	Scoring
<b>6.1 Project Outcomes &amp; Goals.</b> Beyond the project itself, what long-term outcomes would demonstrate the success of the project and further statewide planning goals?	<ul> <li>You have explained the issues you are working to solve above, and you will explain what you are going to do below in the work plan, explain the long-term value you hope the project will deliver here.</li> <li>Emphasize outcomes consistent with any relevant provision of the Regional Plan, Vermont's planning goals (24 V.S.A. 4302), smart growth principles (24 V.S.A 2791(13)), and other statute.</li> </ul>	<ul> <li>Does the response communicate a clear policy direction long-term result?</li> <li>Will the outcomes resolve the community needs identified in a way that is consistent with the regional plan(s), Vermont planning goals, smart growth principles and other relevant law?</li> </ul>	5 points
Response: [enter draft response here] (2,000 space character limit)		Sample Response: Long-term outcomes that would demonstrate the success of Pond Village's "empow small-scale makers project" include infill and redev of a vacant brownfield site for multi-tenant and low production, processing, and repair uses. These pro- outcomes are consistent with the regional plan and Vermont's statewide emphasis on development are development in and around centers.	vering velopment w-impact ject d

6.2 Priority Project Categories. Which of the following statewide priorities does this project address? (select all that apply) not applicable (project is a local priority)	<ul> <li>Each year the projects recognizes projects that meet statewide priorities.</li> <li>Projects meeting more than one priority will score higher than projects meeting only one priority.</li> <li>Unsure if your project qualifies? Contact program staff.</li> </ul>	
Equity-oriented projects focused on reducing unfair impacts to lower-resourced, under-served, and historically excluded communities, people and/or businesses, which may integrate an equity impact assessment	<ul> <li>Example Projects:</li> <li>An equity impact assessment of municipal plan policies on households living in poverty.</li> <li>Capital planning for private-public infrastructure investments in a manufactured home community.</li> <li>Transportation, housing, and economic needs assessment for service industry workers in resort communities throughout the region.</li> <li>Public outreach catered to new Americans</li> </ul>	
Housing-related projects (not eligible for funding from the Bylaw Modernization Grant Program)	<ul> <li>Example Projects:</li> <li>Housing-focused municipal plan amendments</li> <li>Strategic action plan to develop housing in and around a village center</li> <li>Creation of a guide to help residents visualize infill opportunities and housing types in existing neighborhoods to encourage compatible development and maximize existing infrastructure.</li> </ul>	
Planning for a <u>NEW</u> designated area	<ul> <li>Example Projects:</li> <li>A bylaw project that prepares a community for a <u>neighborhood development area</u> or <u>downtown</u> designation</li> <li>NOTE: Preparing an application for a new <u>village center designation</u> will not receive priority as a stand-alone project since this designation process is simple and requires no additional funds</li> </ul>	
Specific-Area Improvement Plans for a designated area	Physical design plan for designated downtown or village improvements.	
Preliminary/phased planning (visioning, outreach, concept development, scoping, or design) that helps qualify a project for known implementation funding	<ul> <li>A recreational planning and design project to ready a project for State recreation implementation funding</li> <li>Community outreach, development-modeling, and situational analysis for village wastewater</li> </ul>	
Innovative and original statewide model projects (such as American Rescue Plan Act-leveraged projects, new intermunicipal cooperation, or coordinated design/infrastructure investment and planning for smart- growth neighborhoods)	Example Projects: A placemaking community arts plan project integrating local heritage preservation A team-based student planning competition and award for best municipal plan proposals structured by a user-friendly workbook	

<b>6.3 Priority Project Explanation.</b> Explain how the project furthers the selected statewide priority project(s).	Projects must clearly and directly relate to the categories above to be eligible.	Does the project clearly relate to one or more statewide priority listed in this section?	10 points
Response: [enter draft response here] (2000 space character li		Sample Response: Mountain Town, Hill Town, and Town consortium project furthers the statewide m projects priority. We are working together to addr lack of interest in appointment to the boards of list limited assessment choice by expanding our purch power for professional assessment services throug municipal agreement. As far as we know, this wou first initiative of its kind in Vermont and has the po- improve the quality of each town's grand list.	odel ess the ters and asing th an inter- Id be the
<ul> <li>6.4 Designated Areas. Please select all designations held by the municipality and explain how the project will relate to the designated area(s).</li> <li>Village Center</li> <li>Downtown</li> <li>New Town Center</li> <li>Neighborhood Development Area</li> <li>Growth Center</li> <li>not applicable (no designation)</li> </ul>	<ul> <li>You can learn more about state designations at these links: <u>downtowns</u>, <u>village centers</u>, <u>new town centers</u>, <u>growth</u> <u>centers</u>, and <u>neighborhood development</u> <u>areas</u></li> <li>Use the <u>Planning Atlas</u> to see the locations of state designated areas.</li> <li>Find a list of state designated areas <u>on</u> <u>Vermont's Municipal Planning Data Center</u></li> </ul>	✓ Designation status verified by DHCD.	
6.5 Designated Area Projects. If the project relates to any of the designated area(s) selected above, please explain.	<ul> <li>Projects that relate to state designated areas receive priority in accordance with 24 V.S.A. Chapter 76A.</li> <li>If the project relates to multiple state designated areas, the score is cumulative up to 20 points</li> </ul>	<ul> <li>✓ Reviewers will assign priority points to the highest scoring "core" designation to which the project relates: downtowns (15 points), village centers (10 points), new town centers (5 points), and any add-on designations: growth centers (5 points), neighborhood development areas (5 points) up to 20 points.</li> <li>□ Does the project have a clear connection to the designated area(s)?</li> </ul>	20 points
Response: [enter draft response here] (2000 space character li	mit)	Sample Response: The Town of River has a designation, making it eligible for 15 priority points proposed capital improvement plan project will croschedule for sidewalk investments in both designation	rea s. The eate a
Section 7: ML	<b>JNICIPAL RESOLUTION &amp; GR</b>	ANT ROLES	
Questions	Guidance to Applicants	DHCD Evaluation Criteria	Scoring

Vermont Department of Housing and Community Development

7.1 Grant Roles. Identify the following grant roles that correspond to the roles identified in the Municipal Resolution Form. Municipal Authorized Official: [select from online menu] M/AO Title: [enter draft response here] Alternate Municipal/Authorizing Official (M/AO): [select from online menu] Alt M/AO Title: [enter draft response here] Grant Administrator: [select from online menu] GA Title: [enter draft response here]	<ul> <li>Print and complete the <u>Municipal</u> <u>Resolution Form</u> offline.</li> <li>You can ATTACH the resolution in the online application or mail it to DHCD.</li> <li>More information about the responsibilities and permissions of the MPG Roles are available <u>here</u>.</li> <li>Note that Municipal/Authorizing Official (M/AO) role can only be attached to this application by DHCD staff member Jenni Lavoie Jennifer.lavoie@vermont.gov.</li> <li>If this is a consortium application, remember that each participating municipality must complete a resolution designating the same Municipal/Authorizing Official and Grant Administrator, and upload consortium resolutions in the online Application Attachments Form.</li> </ul>	✓ Evaluated and scored under application quality.
---	---	---

WORK PLAN & BUDGET FORM			
Sectio	on 1: WORK PLAN AND BUD	GET	
Questions	Guidance to Applicants	DHCD Evaluation Criteria	Scoring
Work Plan. Outline the project approach by listing the major tasks and associated costs in the table (below).	<ul> <li>Successful applications and projects invest time and focus on the work plan and budget.</li> <li>Include all tasks and costs that will be paid for by the Municipal Planning Grant and match funds. If your application is selected for funding, the following work plan and budget will become Attachment A to the Grant Agreement and will be the official description of the work you are expected to accomplish with project funding.</li> <li>Break out the project's tasks into pieces that are not overly broad or too specific,</li> </ul>	<ul> <li>✓ Eligibility verified by DHCD: is any ineligible activity included (see program guide)?</li> <li>□ Is it a single project with a realistic scope for an 22-month time frame?</li> <li>□ Is the work plan effectively sequenced?</li> <li>□ Are the work plan tasks sufficiently detailed and appropriate to the project type, identified needs, and the community situation?</li> <li>□ Does the work plan reflect the public engagement identified above?</li> <li>□ Are State agencies likely to have oversight authority identified for coordination?</li> </ul>	15 points

		showing the flow of activities and assoc Projects that invo by other State agen Agency of Transpor identified for coord plan.	iated costs. Ive regulatory Icies (such as tation) must I	oversight the be					
Work Plan: enter of Task Name	draft response in table below Task Description	Paid Personnel Category: Consultant, RPC	If other, specify	Hours	Hourly Rate	Personnel Cost (will auto-	Material Description	Material Cost	<b>Total</b> (will auto-
		Staff, or Other				calculate online)			calculate online)
State Grant Funds. Enter the amount of state grant funds you are requesting.		<ul> <li>After entering the amount of STATE GRANT FUNDS being requested (at least 90% of the total project cost), click SAVE in the online form and all other fields will automatically calculate based on the information entered in the work plan and budget table.</li> <li>After you complete the task table, enter</li> </ul>		<ul> <li>✓ Eligibility verified by DHCD:</li> <li>✓ Does the budget include the minimum 10% match (calculated in work plan &amp; budget)?</li> </ul>					
		the State Grant Funds (Grant Amount Requested) and click SAVE. <u>The Total</u> Project Cost, Total Match Funds, Minimum							

	<ul> <li><u>Required Match Funds, and Additional</u> <u>Match Funds will automatically calculate in</u> <u>the online form.</u></li> <li>Municipalities may apply for any grant award dollar amount between \$2,500 (minimum) and \$26,400(maximum),</li> <li>\$39,600 (maximum consortium) with a minimum cash match requirement of 10%.</li> <li>The required 10% match is based off the requested Total Project Cost, NOT STATE GRANT FUNDS</li> <li>Match funds beyond the minimum 10% may be included to demonstrate additional community support.</li> <li>Please note that in-kind contribution or contribution of staff or others' time cannot be offered as a match.</li> </ul>			
<ul> <li>State Grant Funds Response:</li> <li>Total Project Cost (will auto-calculate in online form)</li> <li>State Grant Funds (Grant Amount Requested): \$ [enter amount here]</li> <li>Total Match Funds (will auto-calculate in online form)</li> <li>Minimum Required Cash Match Funds (10% of Grant Funds): (will auto-calculate in online form)</li> <li>Optional Additional Match Funds (will auto-calculate in online form)</li> </ul>		Sample Response: • Total Project Cost: \$12,000 • State Grant Funds: \$10,000 • Minimum Required Cash Match Funds (10% of the Total Project Cost): \$1,200 • Additional Match Funds (optional): \$800 • Total Match Funds: \$2,000		
Sectio	n 2: BUDGET DOCUMENTAT	ION		
Source of Match. Describe source(s) of match funds.	<ul> <li>Contribution of municipal staff or volunteer's time cannot be offered as a match. Other contributions, while not required, may be documented here as well.</li> </ul>	✓ Eligibility verified by DHCD.		
ource of Match Response: [enter draft response here]		Sample Response: General Fund Planning Budget		
Budget & Cost Estimates. Explain how you developed a realistic budget.	<ul> <li>DHCD maintains a list of potential project consultants <u>here</u>.</li> <li>Please provide a letter or other documentation from a consultant with a cost estimate for tasks, including hourly rate.</li> </ul>	<ul> <li>✓ Eligibility verified by DHCD:</li> <li>✓ Is the budget within the allowable minimum \$2,500 /maximum \$26,400 (single) or \$39,600 (consortium)?</li> <li>✓ Does budget include any ineligible "in-kind" contributions?</li> </ul>	20 points	

	<ul> <li>You can ATTACH the document in the online application or mail it to DHCD.</li> <li>Other ways to develop a realistic budget: discuss with a municipal official or regional planner who frequently procures planning services; coordinate with the RPC to develop the work plan and budget; undertake a pre-application bid; or research similar projects.</li> </ul>	<ul> <li>Does the budget align with work requested for each task?</li> <li>Is the overall funding realistic and adequate for the proposed work plan?</li> <li>Does the match reflect any organizational partnership or extra funding commitment that significantly exceeds the minimum required?</li> <li>Are the cost estimates and budget allocations documented and realistic?</li> <li>Is the project's budget informed by input and guidance from planning professionals or a preapplication bid process?</li> <li>Did the applicant obtain more than one estimate/quote to determine a realistic budget?</li> </ul>	
Project Approach Response: [enter draft response here]		<b>Sample Response:</b> As volunteer/citizen planning commissioners, we were uncertain how to organize consultant planning project. So, we reached out to Regional Planning Commission and called two firms DHCD's consultant <u>list</u> to explore different project approaches, available expertise, and average hourly This helped us develop a better work plan with a tir and budget that is realistic and offers the public a g value.	e our first the s on y costs. meline
	Section 3: ACCOUNTING		
Accounting System. What type of accounting system does your municipality use?	<ul> <li>Responses to the accounting questions are used for administrative risk assessment purposes only and will not impact the competitiveness of your application.</li> </ul>	✓ Reviewed by DHCD.	
Accounting System. Does your organization have an accounting system that will allow you to completely and accurately track the receipt and disbursements of funds related to the award?	State funds cannot be awarded to municipalities who are (a) suspended or debarred by the Federal Government; (b) delinquent in submitting their subrecipient annual reports; or (c) delinquent in submitting their Single Audit Reports (if required).	✓ Eligibility verified by DHCD.	

APPLIC	CATION ATTACHMENTS FOR	RM	
<ul> <li>✓ Single Municipality or Lead Municipality Resolution</li> <li>✓ Budget &amp; Cost Estimates</li> <li>Optional Attachments</li> <li>□ Project Location Image(s)</li> </ul>	<ul> <li>In the online application, this form is used for uploading any additional files up to 30MB in size, including supporting text, maps, photographs, etc.</li> <li>Enter a brief name for your document, click the 'Choose File' button to browse your computer and select the document you want to attach, then SAVE at the top of the page.</li> <li>If you cannot scan and upload an attachment, feel free to email it directly to Grant Administrator, Jenni Lavoie, Jennifer.lavoie@vermont.gov.</li> <li>Only attach as much as is needed to avoid overwhelming reviewers.</li> </ul>		
	<ul> <li>Up to 10 points are assigned for application quality.</li> </ul>	<ul> <li>□ Is the application clear, internally consistent, on-topic, specific, and easily understood?</li> <li>✓ DHCD may reduce scores for poor administrative performance for past grants.</li> </ul>	10 points
		TOTAL SCORE	120 points

Once your draft application is complete, please copy and paste your narrative responses into the <u>online application in GEARS</u>. Save the online application frequently. To create or update a GEARS account, see instructions here: <u>https://accd.vermont.gov/community-development/funding-incentives/municipal-planning-grant/applicant-guidance</u>.

For questions about the competitive criteria or application questions, please contact <u>Jacob Hemmerick</u> at 802-828-5249. For questions regarding GEARS, the online Grants Management System, please contact <u>Jenni Lavoie</u> at 802-828-1948.

#### Staff Report for week ending November 11, 2022:

- Continue to assist in the training of the Asst. to the City Manager for work related to the city website;
- Permitting has maintained its pace;
- Met with City Manager regarding timelines as laid out in the draft Capital Improvement Plan;
- DRB will have one applicant at their December 1<sup>st</sup> hearing date for a request of a variance to the setbacks on their property for previously constructed porch and deck;
- Working on the North End Hazard Mitigation Grant application;
- Presented my 2 department's budget drafts to the City Council last week;
- CVRPC Executive Committee's search committee has received 9 applications for the Executive Director position, reviewing and scoring those;
- Attended regular CVRPC Monthly meeting this week;
- Held an interview with an applicant for the Permit Administrator position;
- Attended the VCDP (Vermont Community Development Program) Board meeting for the Barre Recovery Residence Implementation Grant, representing Barre City as the Grantee;
- Friday, November 11, 2022 City Hall is closed in observance of Veteran's Day.